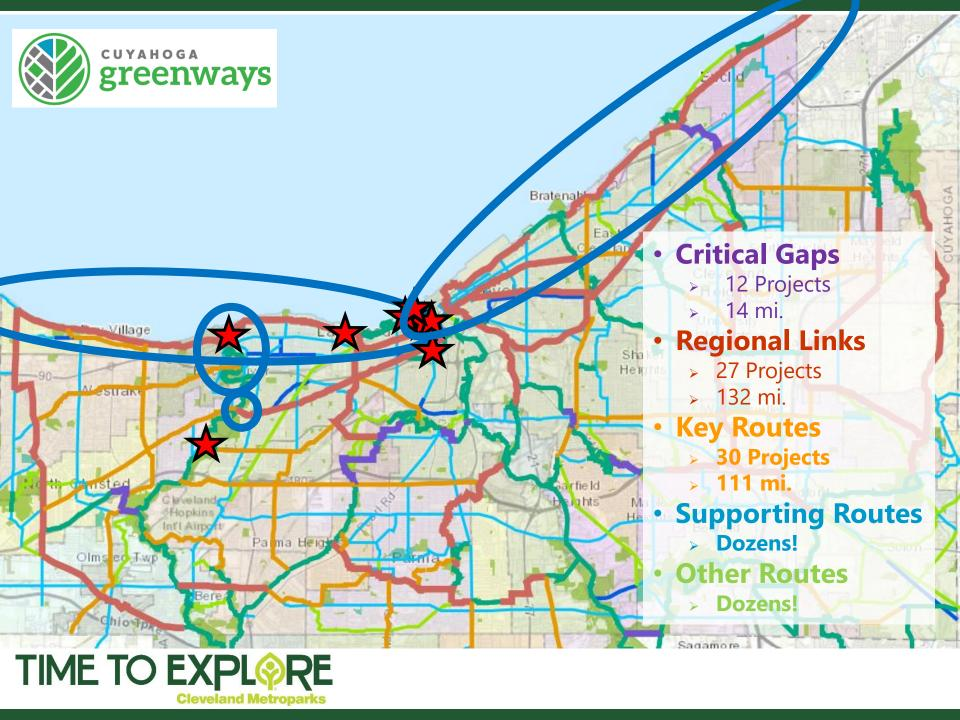


Trail Planning Efforts

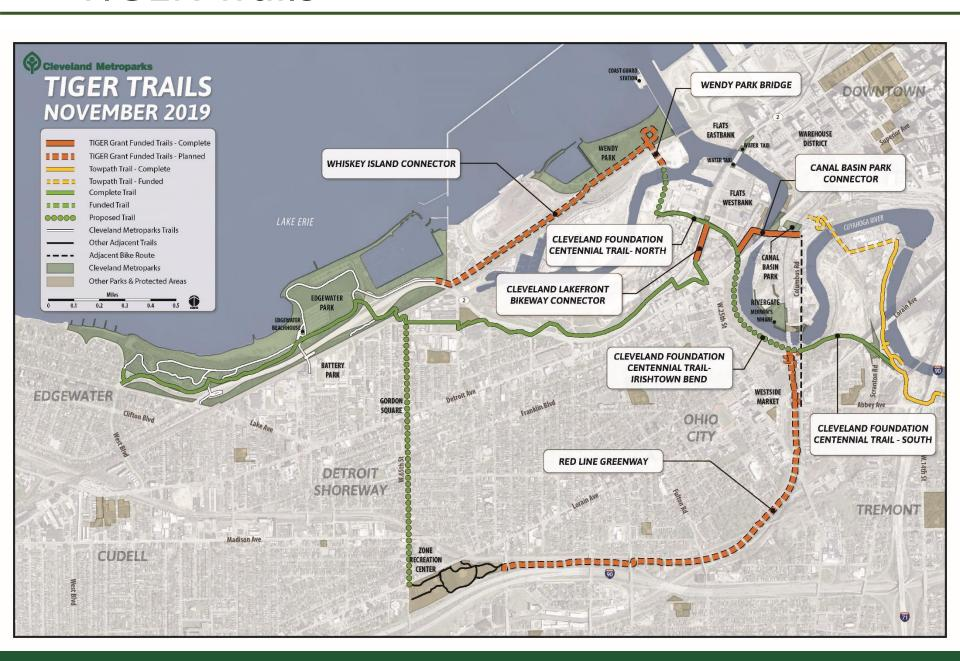
- Regional Focus:
 - Cuyahoga Greenways Plan
 - Cuyahoga Greenway Partners
- West Side Focus:
 - Community Confluence
- Upcoming Studies
 - Cuyahoga County Lakefront Public Access
 - NOACA-led TLCI: Regional Lakefront Transportation Connections
 - NOACA-led TLCI: Metroparks Transportation Connections







TIGER Trails



TIGER Trails – Whiskey Island Connector








TIGER Trails – Wendy Park Bridge









TIGER Trails – Red Line Greenway











TIGER Trails – Connectors









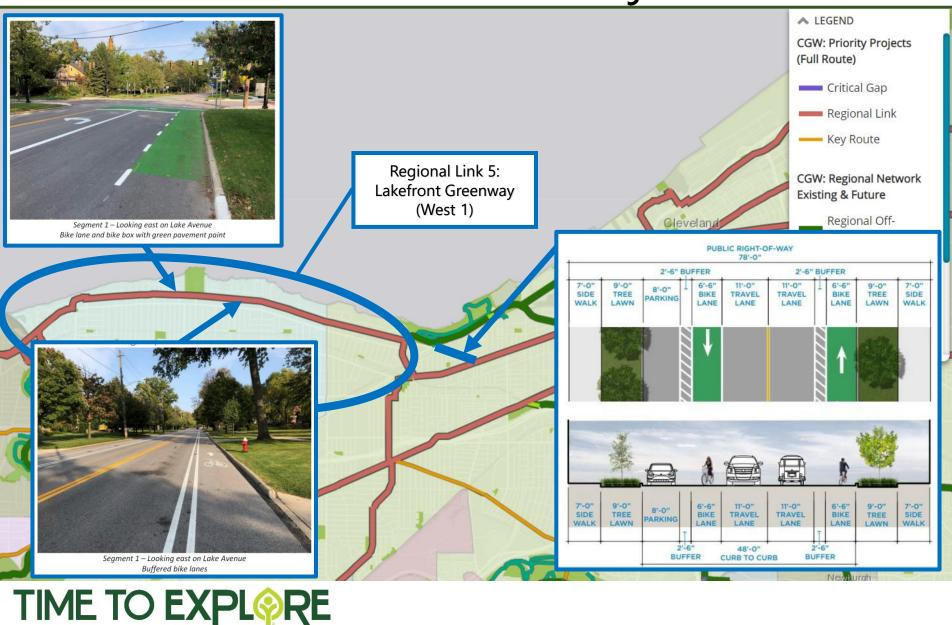
Lake Avenue – US/State Bike Routes

System Background



Lake Avenue – Current Projects

Cleveland Metroparks



Lake Avenue – Opportunity



Valley Parkway & Detroit/Sloane Intersection





Valley Parkway & Detroit/Sloane Intersection



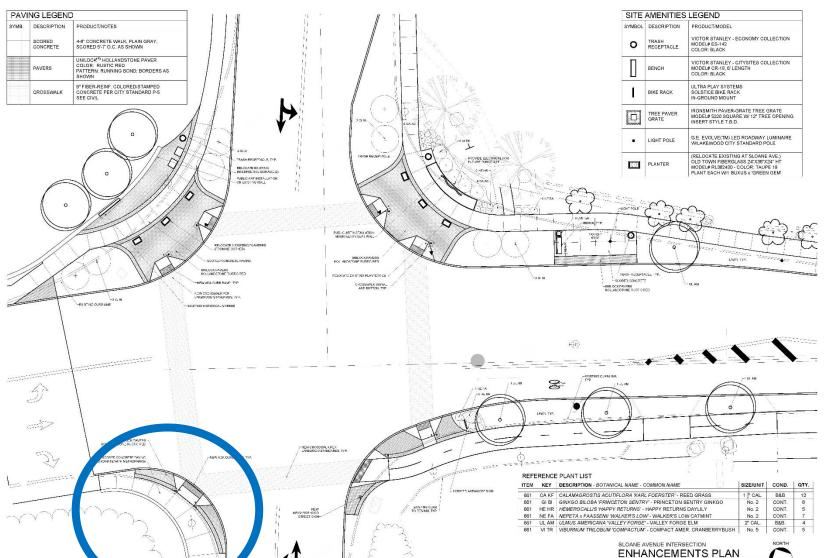
Detroit Avenue Improvements Sloane Avenue to Graber Avenue







Valley Parkway & Detroit/Sloane Intersection



ANUT 2020 05:10 Oby ASIR Public Meeting

DETROIT AVENUE PEDESTRIAN
SAFETY IMPROVEMENTS

BOULEVARD STUDIOS LLC
LAMSSOAVE AGENTINET LLAMS FLAMING

62 VALLEY BROOK LANE MACEDONIA, OH 44056 EL 440-82*-7704


ARCHITECT'S PROJECT NO

QUENTS PROJECT NO.
20-009
SHEET NO.

L1.1

Copyright (C) 2017

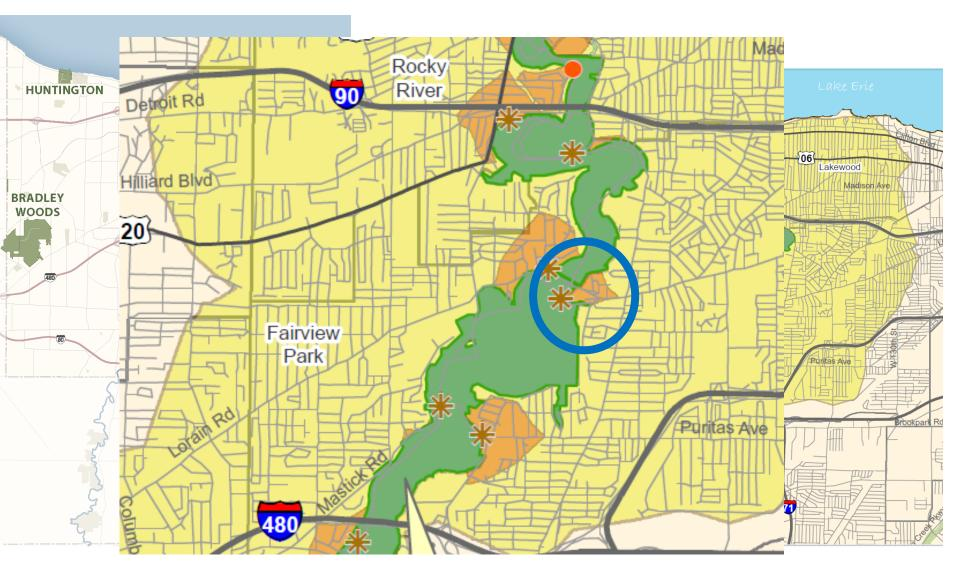
Southwest Corner – Existing Conditions



Southwest Corner – Mile Marker Zero Plaza Concept

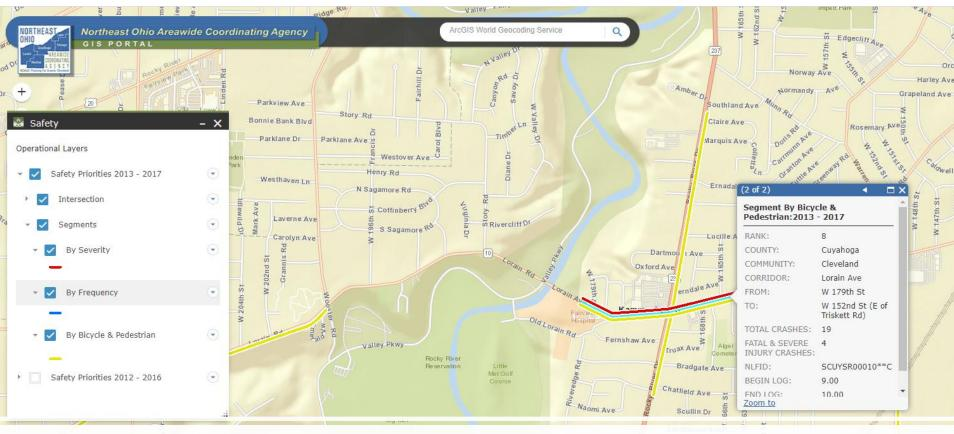


Old Lorain Road – Access Study





Old Lorain Road - Safety



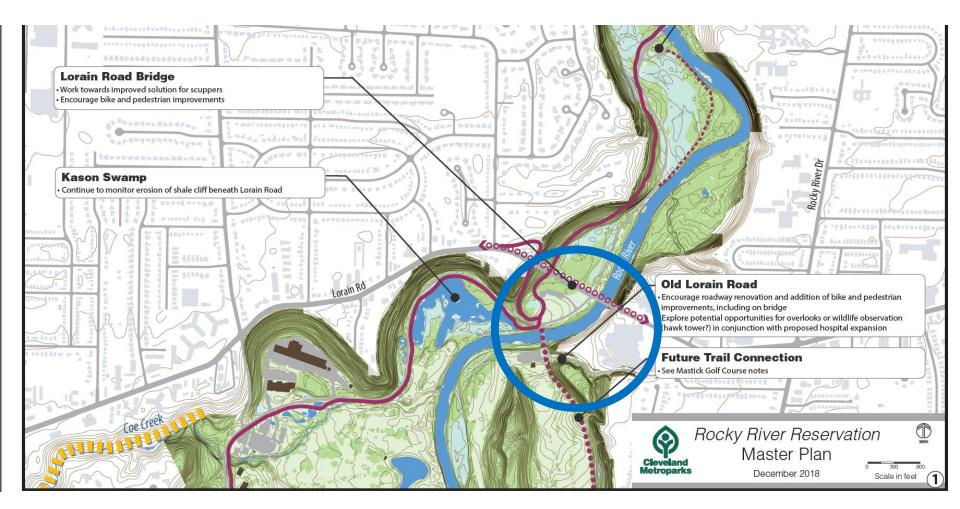
NOACA Bicycle and Pedestrian Safety Priorities





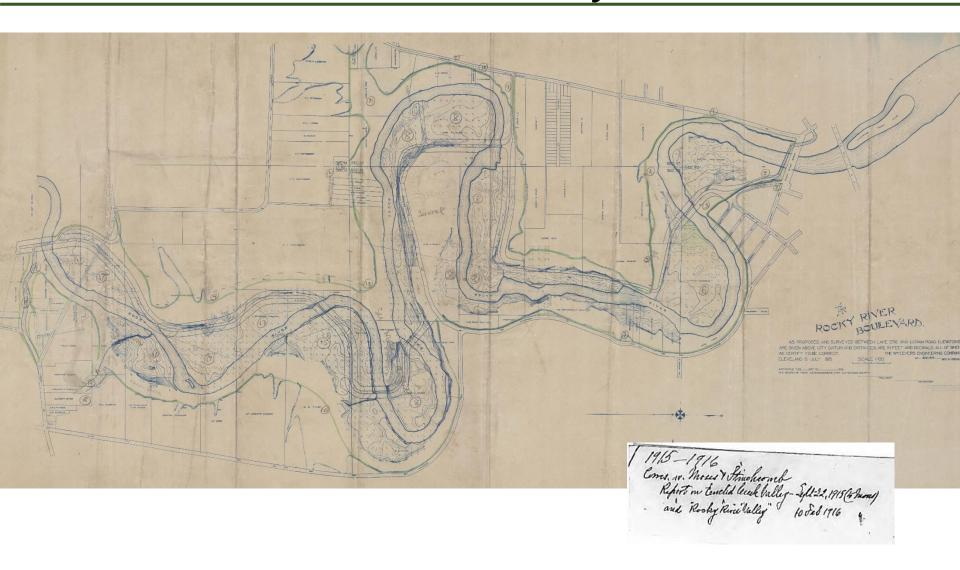
Old Lorain Road – Master Plan

Reservation Master Plan



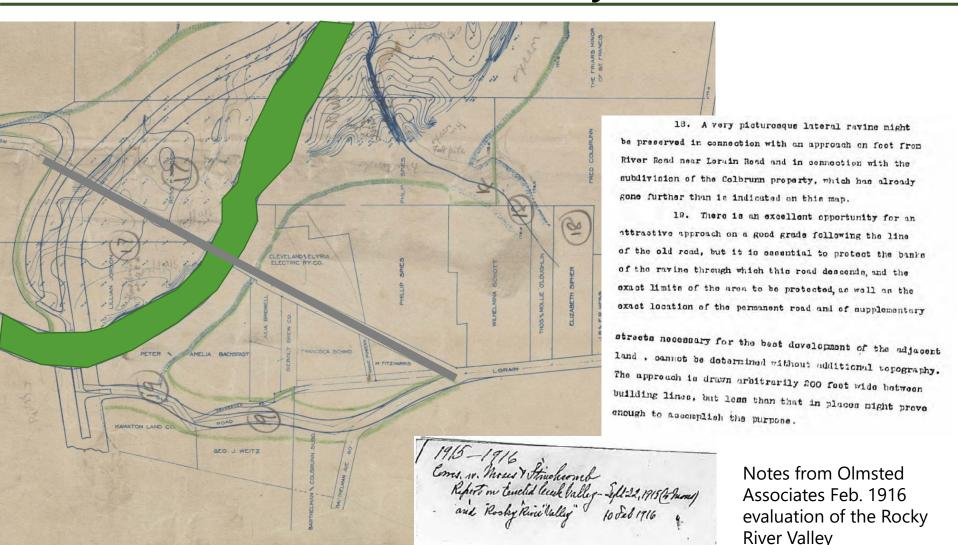


Old Lorain Road - History

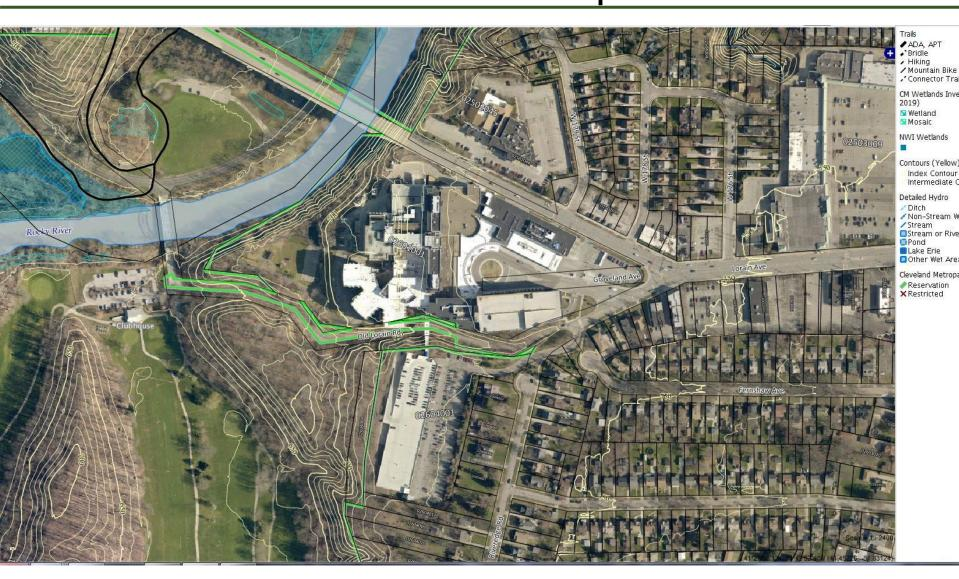




Old Lorain Road - History



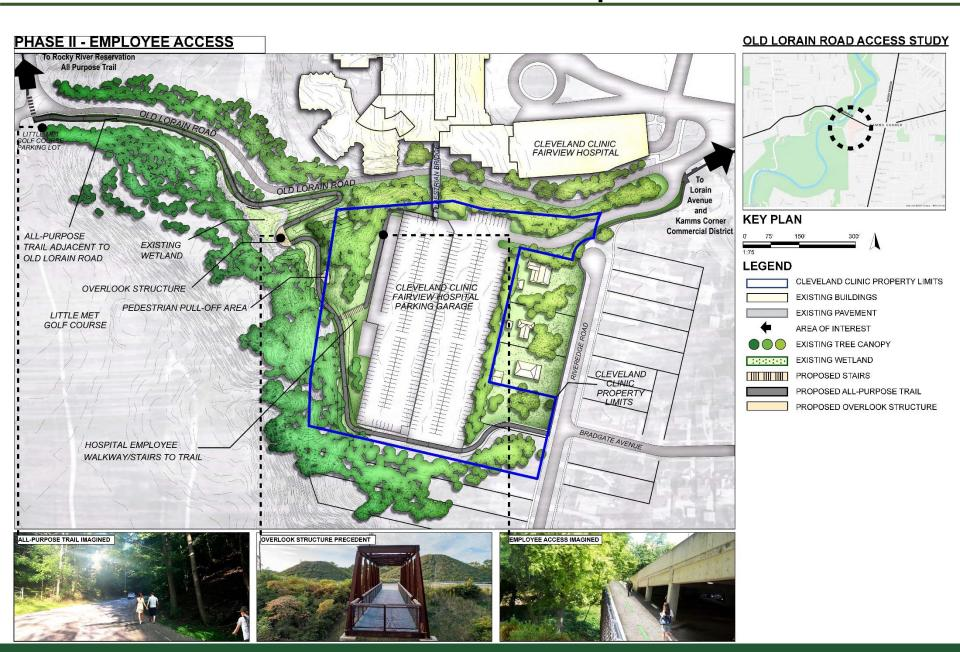


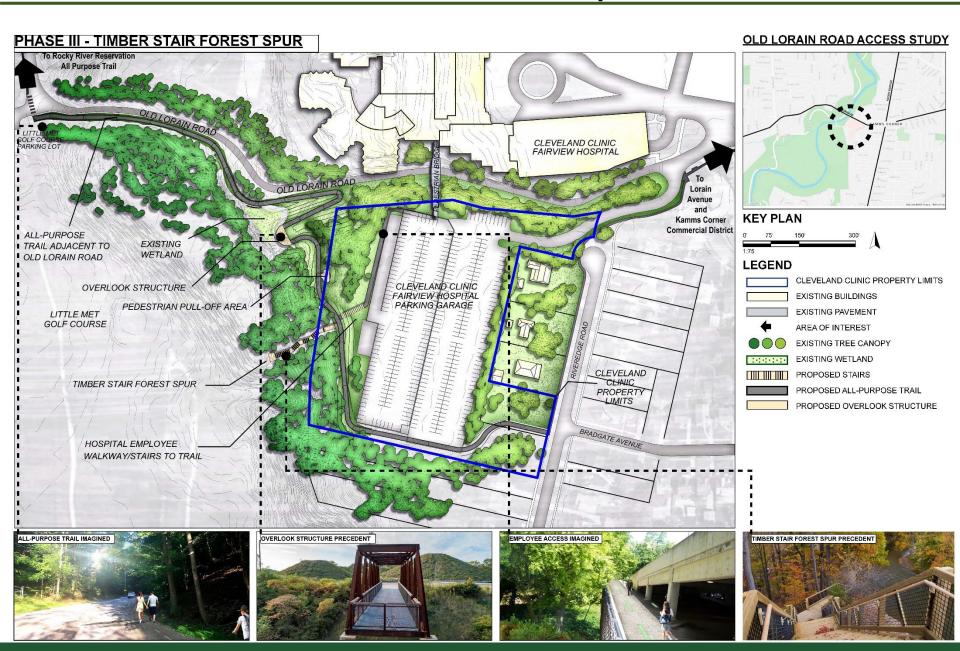




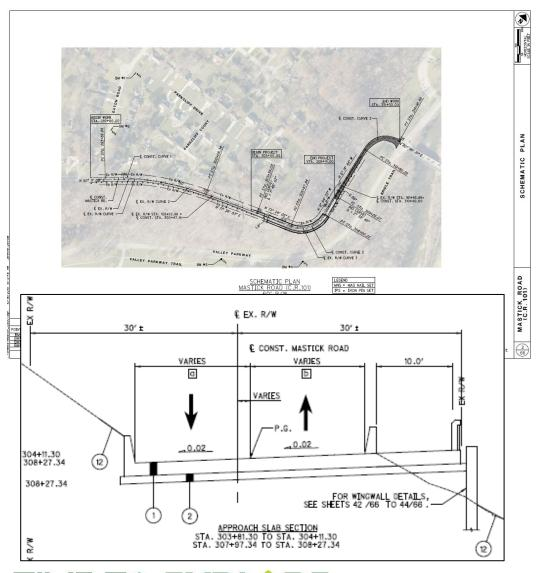


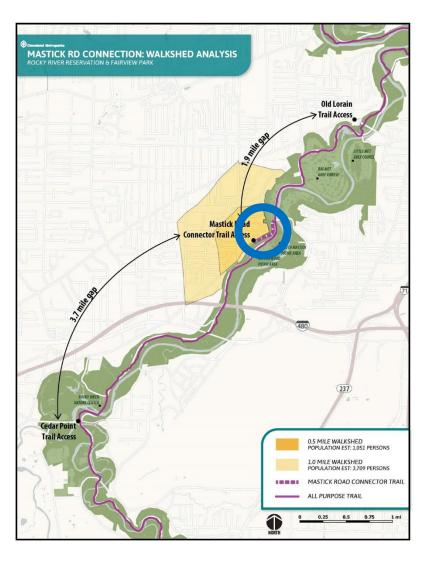






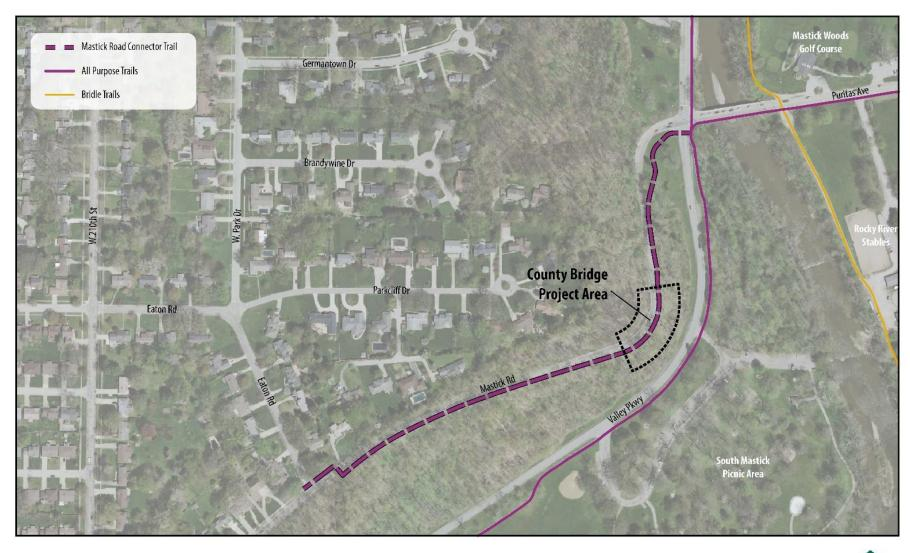
Mastick Road Bridge Project







Mastick Road Connector Trail



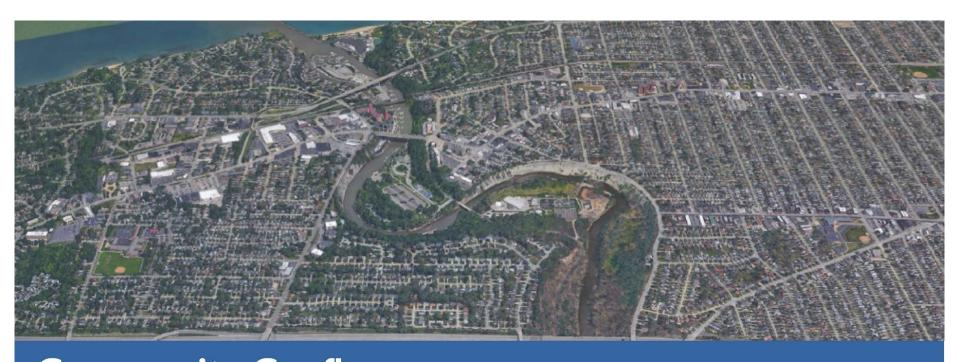
Mastick Road Connector Trail

Cleveland Metroparks

Mastick Road Bridge Project



Community Confluence



Community Confluence:

Connecting the Cities of Lakewood & Rocky River, and the Rocky River Reservation

Virtual Community Workshop #2 - Presentation



















Community Confluence

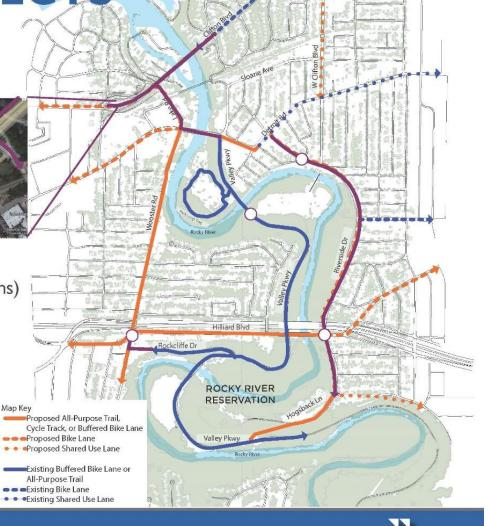


Corridors & Segments:

- Clifton Boulevard & Lake Road
- · Riverside Drive
- Detroit Road Bridge (See Urban Design Interventions)

Intersections:

- Clifton Boulevard & Lake Road
- Riverside Drive & Graber Drive
- · Wooster Road, Hilliard Boulevard, & Rockcliff
- Valley Parkway Trail Crossing (See Urban Design Interventions)
- · Hilliard Boulevard & Riverside Drive



Community Confluence – Concepts

FOCUS AREA Urban Design Interventions





Detroit Road Bridge Existing Conditions





Community Confluence – Concepts

05

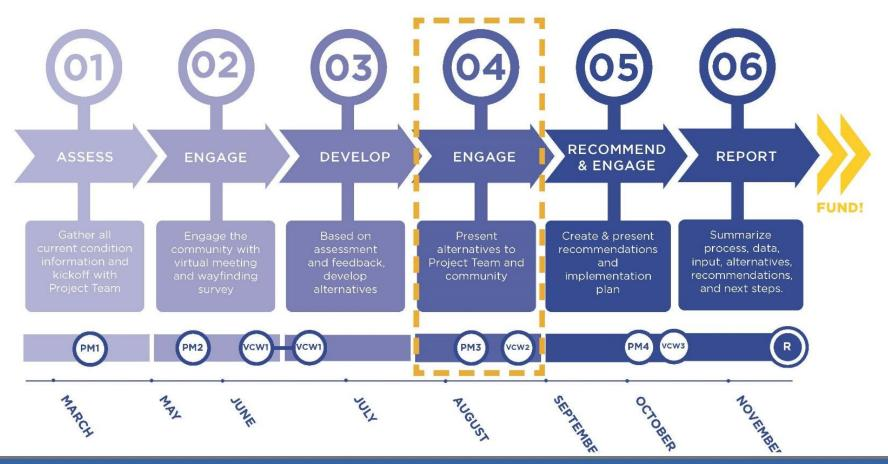
DETROIT BRIDGE CONCEPT

Focus Area




Community Confluence

07 NEXT STEPS



Cuyahoga County Lakefront Public Access Plan



INTRODUCTION

This year NOACA focused its Planning Studies program on projects that promote regional benefit.

- The Regional Lakefront Transportation Connections TLCI Plan will (partnering with all Cities along the lakefront in Cuyahoga, Lake and Lorain Counties):
- Improve access to Lake Erie for all users from the surrounding counties
- Strengthen transportation to and along the lakefront corridor throughout the region and;
- Evaluate appropriate locations for regional development;
- Identify areas of environmental concern throughout the region;
- Synch all lakefront plans into one master regional plan;
- Expand on the Lorain County Lakefront Connectivity TLCI





